

LARGE 3-BEDROOMS



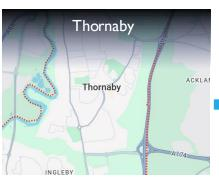
Best Locations for Investment

Location Map



North East **England**

Middlesbrough Stockton **Darlington Durham** Redcar **Hartlepool** Saltburn & Skelton **Ferryhill Bishop Auckland And Many More Towns**





















Large 3-Bedrooms

Front View

A 3-bedroom mid-terraced. Located in the picturesque town of Thornaby, just south of Stockton-on-Tees and close to local amenities.





Street Views


















Large 3-Bedrooms

Open Plan Lounge

The open plan lounge offers views to the front of the house and access to the rear garden and kitchen.







Kitchen

The kitchen provides space for worktops and kitchen appliances. It also provides access to the rear garden.




















Large 3-Bedrooms

Stairs and Landing

The staircase leads to the first-floor landing.





Bedroom 1

Bedroom 1 overlooks the front of the property.



















Large 3-Bedrooms

Bedroom 2

Bedroom 2 provides views to the rear of the property.







Bedroom 3

Bedroom 3 is currently being used as a storage room.



Bathroom

The bathroom provides a sink, toilet and shower/bath facilities.

















Large 3-Bedrooms

Rear Garden

The rear garden is accessible through the kitchen.





















Large 3-Bedrooms

Stockton on Tees









Infinity Bridge



Millenium Bridge







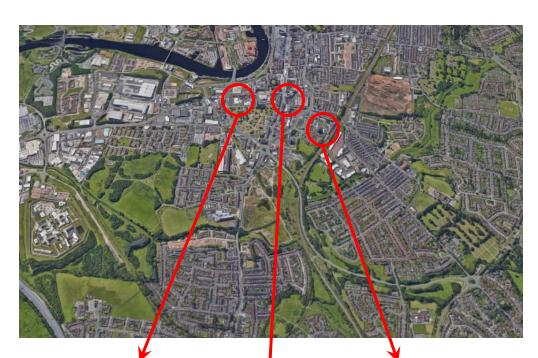




Large 3-Bedrooms

Community View

The property is in a prime location in just south of Stockton, close to local Supermarkets, shops and schools.









Left: Stockton Globe Theatre

Right: Stockton Train Station

Bottom Left: Supermarket













Large 3-Bedrooms

Stockton Area - Teesside

A large market town in County Durham situated close to the River Tees and with excellent transport links to Middlesbrough and A-roads connecting the North and Middle of the UK.



Map Key

- 1. Stockton Town Centre
- 2. Durham University
- 3. River Tees
- 4. Golf Course
- 5. Teesside Shopping Park
- 6. Thornaby Train Station
- 7. Stockton Train Station

Map Key

- A. Schools various
- B. Recreational play areas
- C. Local Shops
- D. Bus Route to Town Centre
- E. Local Supermarket



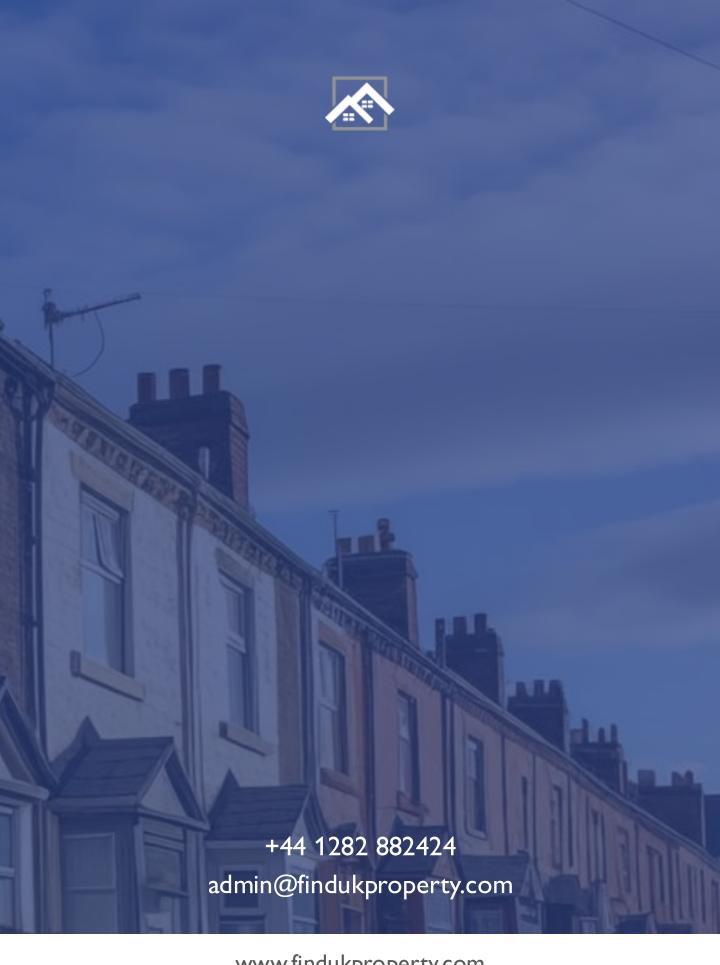












www.findukproperty.com